COLUMBUS PUBLIC HEALTH - HEALTHY PLACES PROGRAM WHERE SHOULD I WALK? Walk Study Checklist

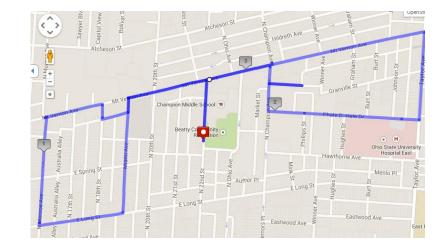
WALKABILITY STUDY

The goals of the walkability study are to increase neighborhood residents walking in their neighborhood and to identify destination places that are within walking distance.

This is done by walking with neighborhood residents to identify positive places to walk in their neighborhood, inventory barriers to pedestrians and bikers, and identify neighborhood destinations.

STUDY INFORMATION

Community Name	North of Broad/ NES PACT
Date of Walk Study:	April 6, 2015
Participants:	City Staff: 2
	Adults: 7
	Children: 0
Distance Walked:	
	3.2 miles
Weather Conditions:	Rainy



OVERALL COMMENTS:

The North of Broad and NES PACT Neighborhood PRIDE area is a walkable community- it has great connectivity, public art is present, and there are places to walk/ gather, such as the various community gardens and the Beatty Recreation Center. However, walking barriers exist in this area- there are concerns regarding conditions of sidewalks, aesthetics (specifically litter), and safety. Yet, neighborhood residents are passionate about reviving this neighborhood and are building strong partnerships to make it happen.



PLAYABILITY/RECREATION

Playgrounds where these conditions were observed:

	Available shade.									
	Benches or tables for seating.	Beatty Recre	ation Cent	er						
۵	Water Fountains.									
GOOD	Play equipment appropriate for young children.	Beatty Recre Place	ation Cent	er, No	rth C	hampi	on/ Pc	oindex	ter Community Gather	ng
	Smooth asphalt playground.									
	Regularly mowed open spaces.	Beatty Recre Spring	ation Cent	er, cor	ner c	of Long	g St an	id Mia	mi, corner of Monroe a	ind
	Lack of available shade.									
FAIR	No benches or tables for seating.									
	No working water fountain.									
	Unsafe playground equipment.									
POOR	Deteriorated asphalt.									
	Open spaces that are not mowed.									
	FING: Overall, how would you rate the eational opportunities in your neighborhood?	Circle one:	Few >>	1	2	3	4	5	>>Many	
0	MMENTS: The Beatty Recreation Center off	ere outdoor pla		ant and	d a h	ackath	alland	t tonn	is court There is also	<u></u>

COMMENTS: The Beatty Recreation Center offers outdoor play equipment and a basketball and tennis court. There is also an outdoor play station next to the Poindexter Community Gathering Place as well as open green space along Hughes St. There were few opportunities to sit and no water fountains were seen during the walk audit.







Beatty Recreation Center- playground



Beatty Recreation Center- basketball and tennis court



Poindexter Community Gathering Place



Poindexter Community Gathering Place





NEIGHBORHOOD SIDEWALKS

Q	Sidewalks are wide with room to pass other walkers or walk with a friend.	Mount Verno	on, Long S	t						
GOOD	Sidewalks are continuous throughout the walk.	Monroe, Pha	ale D Hale,	N. Ch	ampi	on				
Ŭ	There is available shade along sidewalks.	Monroe, N. 2	22 nd							
FAIR	Sidewalks are uneven, cracked or broken.	22 nd , Mount Vernon, Intersection of 20 th & Mount Vernon- large hole and construction cones, Long St, 18 th , Monroe, Taylor, fire hydrant in middle of sidewalk on 20 th								
ш	Sidewalks are missing or stop in places.	Spring, 18 th , 22 nd)	Granville,	Mount	Vern	on, Mia	ami, N	18 th ,	N. 22 nd (239-247 N.	
POOR	There are no sidewalks or designated walking areas.									
	FING: Overall, how would you rate the sidewalks in reighborhood?	Circle one:	Few >>	1	2	3	4	5	>>Many	
pla hyc anc	MMENTS: For much of this PRIDE area there arces, or are narrow to walk along. Sometimes of lrant in the middle of sidewalk). There are wide a tree buffer along parts of the road. It is also ch distinguishes the North of Broad neighborh	obstructions w er sidewalks a o exciting to se	ere preser llong Mour	nt in the nt Vern	e side on ar	walk m nd Long	naking g St tha	it diffi at also	cult to walk (ex. Fire provide ADA ramps	



WHERE SHOULD I WALK? WALK STUDY CHECKLIST



Obstruction in sidewalk at Mount Vernon and 20th intersection



Metal slab sticking out of sidewalk



Fire hydrant in middle of sidewalk





Unmaintained brick sidewalk



Sidewalk in disrepair




Disintegrating retaining wall that spills into sidewalk



Wide sidewalk with tree buffer



WHERE SHOULD I WALK? WALK STUDY CHECKLIST



Tree height in conflict with walkers



Public art in the neighborhood



Public art




NEIGHBORHOOD STREETS AND FURNITURE

	There are marked crosswalks.	Mount Vern	on, Long S	t						
	Buffers are present on most streets.	Taylor								-
GOOD	Transit stops are present in the neighborhood.	Mount Verne	on, Long S	t, N C	Dhio, N	Cham	pion			-
Ö	There are places to sit along the sidewalks.									_
	Bike lanes are present.	Sharrows or	n N. Champ	oion /	Ave					-
۲	Buffers are present on some streets.	20 th , Monroe	e, Spring							_
FAIR	There are a few marked crosswalks.									
JR	There are no marked crosswalks.									
POOR	There are no buffers present.	N. Champio	n							-
	FING: Overall, how would you rate the streets in reighborhood?	Circle one:	Few >>	1	2	3	4	5	>>Many	
	MMENTS: Crosswalks, pedestrian signal lig rnon and Long St. There are limited place									





Crosswalks and pedestrian signal



Bus stop





COMMUNITY GATHERING PLACES

Streets and addresses where these conditions were observed:

	Neighbors can buy food and groceries.	Edwards Pharmacy, shops at Johnson and Mount Vernon								
GOOD	Neighbors can gather with friends. Neighbors can gather with friends. Community gardens- Intersection of N. 22 nd and Mc Long, & Phale D. Hale Dr, café and bookstore on Lo									
	Neighbors can worship together.	AME church on Mount Vernon, Second Baptist Church on 17 th								
	FING: Overall, how would you rate the opportunities community building in your neighborhood?	Circle one:	Few >>	1	2	3	4	5	>>Many	
CO	MMENTS: There are opportunities to gather a	t nearby com	munity gare	lens,	faith-b	based o	organiz	zation	s, and a few other places	

within or abutting the nearby pride area. No true grocery stores are within the PRIDE area.



Community garden

AME church




SAFETY

	Short, pedestrian-scale lighting is present.	Long St, 20 th								
	Neighbors are outside.	Monroe								
GOOD	Dogs are secured.									
G	Traffic is calm.	Monroe								
	Drivers obey stop signs and crosswalks.									
	Tall, automobile lighting is present.	Mount Vernon,	Long							
£	No one else is outside.	Mount Vernon and 20 th - loitering present								
FAIR	Dogs are intimidating or not secured.									
	Litter is present	22 nd , Miami, Mo	ount Vernon, Ta	aylor						
œ	There is no lighting.									
POOR	Drivers ignore stop signs and crosswalks.									
	Traffic is fast or unsafe.	Mount Vernon								
	FING: Overall, how safe do you feel king in your neighborhood?	Circle one:	Very Unsafe >>	1	2	3	4	5	>>Very Safe	
Ho to c	MMENTS: The busier streets do have f wever, lighting is present along these decrease litter, it still exists on various lk audit, however, some residents felt	routes, which as streets and on i	ssists with visibi	lity. Tł ed prop	nough erties	reside . Man	ents ha iy peop	ave m ble we	ade a concentrated effort ere present throughout the	





Litter present



Tall automobile lighting present



HOUSING

	Houses are well-kept and yards are mowed.	Monroe, N.	21 st							
GOOD	There is no excessive noise.									
9	There is a pleasant feeling about the street.	Spring, Monroe								
FAIR	Houses are not well maintained.	22 nd (261 22 Granville, Ta		retaiı	ning wal	I), Mia	ami, tre	ee ove	ergrowth on Long St,	
F/	Excessive noise comes from houses.									
POOR	Criminal activity may be taking place.	Intersection	of Miami a	nd N	larket A	lley				
	FING: Overall, how would you rate the housing ironment in your neighborhood	Circle one:	Few >>	1	2	3	4	5	>>Many	
the are	MMENTS: The area has a mix of well-main abandoned houses in this area are own occupied are well-kept and there is a de CT neighborhood is a great place to live.	ed by the City edicated group	of Columb	us L	and Bar	nk. Fo	r the n	nost p	eart, the houses and yards that	









Nice houses on Monroe

Abandoned house on Mount Vernon



Abandoned house on Miami

